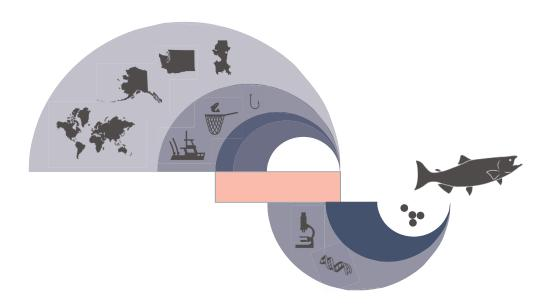
TEAM 2: CONFLUENCE





A CONFLUENCE OF RESEARCH AND COMMUNITY SPACE ON SOUTH CAMPUS

In looking at ways to reimagine UW's existing salmon homing site, we came upon the concept of looking at the proposal as a form of confluence - defined both ecologically as the junction of two rivers, and conceptually as the process of merging. Our intentions were to create a site that could merge aquatic research practices with publicly accessible and community oriented landscape.

Within our mission of developing, testing, and demonstrating innovative aquatic research practices, we wanted to cultivate responsibly. Not just aquatic urban practices, but also the next generation of aquatic practitioners. Our primary goal for the site was to become embedded in the landscape. Balancing the stakeholders goals of research, education, and outreach with our personal goals of: incorporating green infrastructure and passive geothermal cooling

into the inner workings of the site's operations, preserving precious open space in a rapidly developing campus, and creating a research facility that felt like a public landscape, we started by dropping the footprint of the SAFS building below ground.

Looking to precedents such as the Fisher Pavilion in the Seattle City Center, the idea of a garden solarium structure capable of denoting publicly viewable private space, and the aesthetic of the Mammoth Hot Springs of Yellowstone Park's step like topography - we worked to design a space that felt ecologically hybridized. With a green stormwater corridor, pedestrian plaza area, research solarium, green roof viewing platform, and waterfront deck area, we imagine a research landscape that feels like a community hotspot.

By incorporating partionable research space, our goal was to allow for aquatic research practices throughout the year, salmon oriented or not. We increased the SAFS flexible research space to 21,000 sq. ft., complete with programmable conference rooms and outreach classrooms, in an effort to bring back the legacy SAFS has held on campus for the past 60 years.

In a world where hatcheries and other aquatic fishery practices are in trouble, and homing in an urban world has become a gauntlet for all of Puget Sound's species, we envision this proposal as a way for aquatic research practices to merge with publicly accessible and community-oriented education. A confluence of research and community space on South Campus at the University of Washington.

HATCHERIES TODAY: HOMING IN AN URBAN WORLD

HOMING IN AN URBAN WORLD

In 2012, Washington allocated over \$56.7 million in capital funds for statewide hatchery improvements. Research is required to inform policy, develop hatchery reform measures, and implement best management practices.

HATCHERY STATISTICS

- 75% of salmon caught in Puget Sound and 90% of salmon caught in the Columbia River originate from hatcheries
- WA Department of Fish and Wildlife now operates 83 hatchery facilities contributing over \$1 billion to the State's economy
- Concerns about physical barriers and interbreeding have led to reviews estimating that facility renovations now exceed \$150 million

LONG LIVE THE SALMON

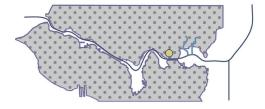
"Salmon are the canary for the health of our collective waters, and a symbol of our ongoing connection to the environment and each other."

Our Vision: A sustainable Northwest with a growing human populaion, a thriving economy, and strong, lourishing salmon runs.

- Long Live the Kings



Figure 1. Mossyrock, one of the 1,166 dams in WA



- UW Hatchery Site
- Modeled Presence
- Documented coho and Chinook Streams
- Chinook: Threatened, Accessible
- Ocoho: Species of Concern, Accessible

Figure 2. Salmon Scape Map Data



Figure 3. Conceptual Diagram: Softening the Urban Gauntlet



ENGINEERING A NEW SHIP CANAL AND URBAN WATERFRONT

Adapted from the Burke Museum Waterlines project, this graphic shows how much Seattle has engineered its waterfront through infrastructure development during the past century. The Hiram M. Chittenden Locks, or Ballard Locks, in addition to the Fremont and Montlake Cuts, represent urban infrastructure salmon must now learn to navigate.

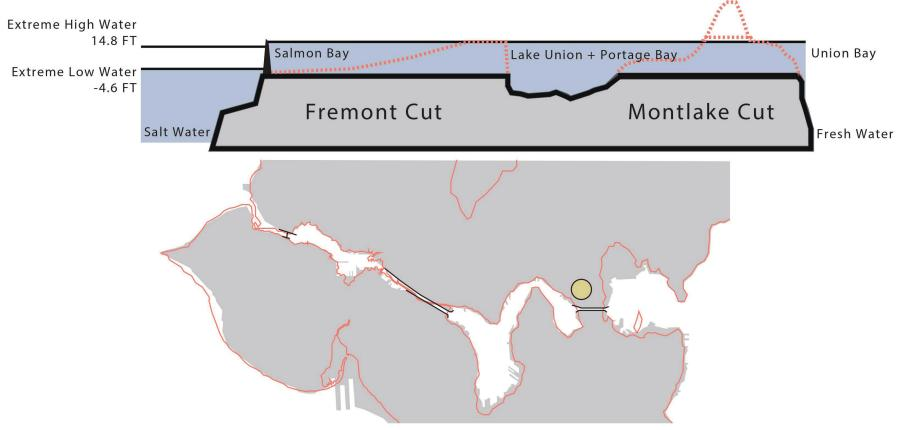


Figure 1. Pre and Post Ship Canal Construction

OUR MISSION + VISION

OUR MISSION

To develop, test, and demonstrate innovative aquatic research and hatchery designs capable of transitioning our urban aquatic operations of today, to the productively viable, ecologically hybridized, and culturally sustaining operations of tomorrow.

OUR VISION

To cultivate responsibly - from aquatic urban practices to the next generation of aquatic practitioners - while working to improve existing hatchery facilities and aquatic research practices throughout Puget Sound.

RESEARCHING

Goal 1: Researching the environmental, economic, and cultural intersections between aquaculture operations and urban waterfronts, in ways that encourage the development of forward thinking applications and methodologies.

SHOWCASING

Goal 2: Showcasing the effect of these evolving best management practices, and the productive potential of urban aquaculture systems as they relate to public education, outreach, and sentiment.

ADVANCING

Goal 3: Advancing the shared efforts of all involved parties, which collectively all want and work for a complicated yet simple concept - more healthy salmon in increasingly healthy watersheds.

IMPLEMENTING

Goal 4: Implementing measurable research findings, in ways which work to creatively reform and redefine our aquatic research facilities, in an effort to structure a more cohesive platform between production and conservation.

INVESTIGATING

Goal 5: Investigating today's relationship with our urban aquaculture operations, in ways that responsibly work to meet tomorrow's demands.

HONORING THE SAFS LEGACY

1913: US Bureau of Fisheries notes to the American Fisheries Society that there is no higher education institution in the US which offers training in fisheries-related subjects.

1915: The UW College of Fisheries was born, the first Fisheries College in the US. Its academic focus was on fishery products and cannery management.


1958: Fisheries Research Institute (FRI) moves to the newly established College of Fisheries. FRI was formed as a result of growing concern over dwindling Alaskan salmon resources. FRI researchers set up field study sites studying the biology of salmon in Bristol Bay, expanding their scope of research.

2000-2015: SAFS's foci eolved from seafood technology and processing methods to environmental studies, fish propagation, and aquaculture. Conservation and restoration of ecosystems and studies of the effects of environmental change on fisheries was added as well, leading to the name change to SAFS in 2000.

OUR GOALS FOR THE SITE: EMBEDDED IN THE LANDSCAPE

RESEARCH
EDUCATION
OUTREACH
COMMUNITY AREA
OPEN SPACE
PASSIVE ENERGY USE
GEOTHERMAL COOLING

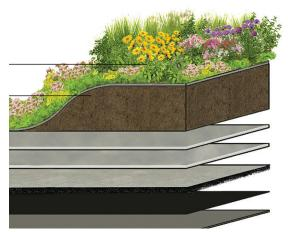
GREEN INFRASTRUCTURE



Passive Energy Use and Geothermal Cooling



Preserving Open Space in a Developing Campus



Green Infrastructure (Xeroflor Canada Inc.)



Preserving Public Space



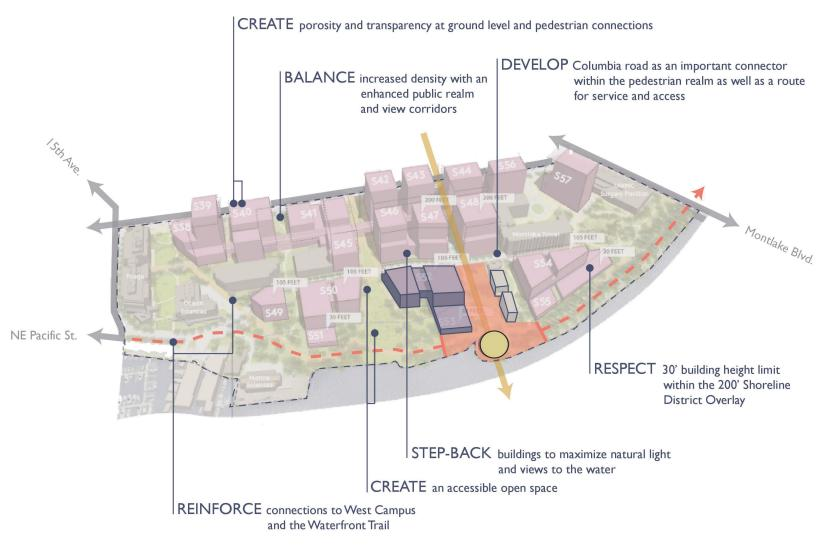
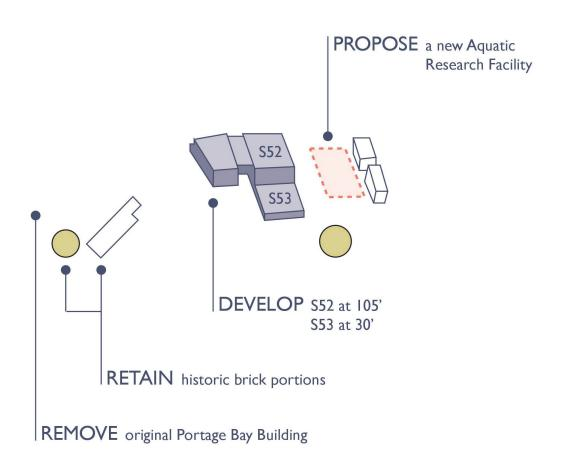


Figure 1. Developing within the 2018 UW Seattle Campus Master Plan for Zone L

THEN AND NOW





Existing SAFS Site and Hatchery Facility

AREA IN TRANSITION

As the 2018 UW Seattle Campus Master Plan unfolds, the original Portage Bay Building is scheduled to be removed, with its historic brick portions set to be retained. Buildings directly adjacent to the site are scheduled to be zoned at 105' outside of the shoreline setback, and 30' within.

PRECEDENTS AND CONCEPTS



Figure 1. Fisher Pavilon Building in Seattle City Center

FISHER PAVILION

The Fisher Pavilion in the Seattle City Center is a prominent example of how landscape architects and building architects can work together to maximize programmatic elements within increasingly precious open space in our downtown city centers.



Figure 2. Garden Solarium

GARDEN SOLARIUM

As a research facility, it is important to denote privately and publicly accessible space. A solarium provides private research to be publicly viewed, helping facilitate the SAFS mission for outreach and education.



Figure 3. Mammoth Hot Springs in Yellowstone Nat. Park

MAMMOTH HOT SPRINGS

In an effort to create a publicly accessible and naturally hybridized outflow portion of the site's fishway, we looked to the topography of the Mammoth Hot Springs in Yellowstone National Park.

Bird's Eye View



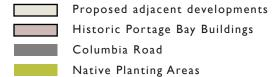
DIAGRAMMATIC SECTION

EMBEDDING RESEARCH INTO THE LANDSCAPE

By dropping the footprint for the SAFS new Aquatic Research Facility into the landscape itself, this proposal works to preserve precious open space in a rapidly developing campus. As building heights are zoned to increase, this improved site for SAFS represents not only a research facility, but a confluence for community public space in the South Campus Area.



SITE



Green Stormwater Corridor

Pedestrian Plaza

Freight Elevator + Water Storage

Research Solarium + Artificial Stream

Green Roof + Viewing Platform

Retrofitted Hatchery Equipment

Processing Corridor

Fishway + Ladder Access

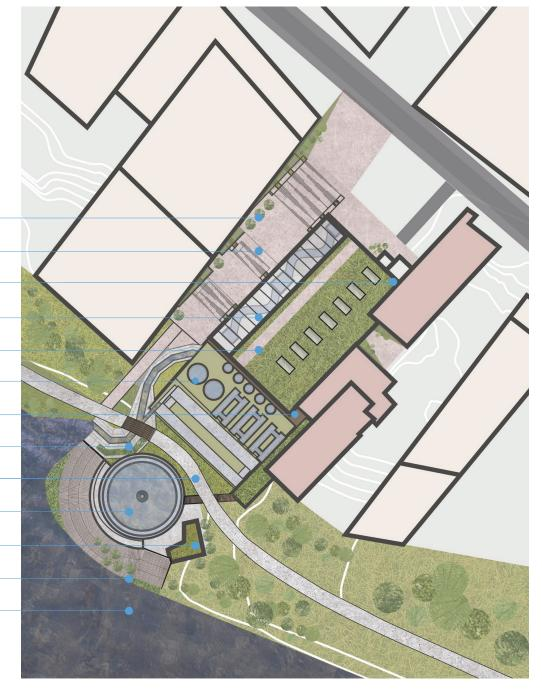
Waterfront + Utility Trail

Homing Pond

Re-Circulating Pump House

Waterfont Deck

Montlake Cut



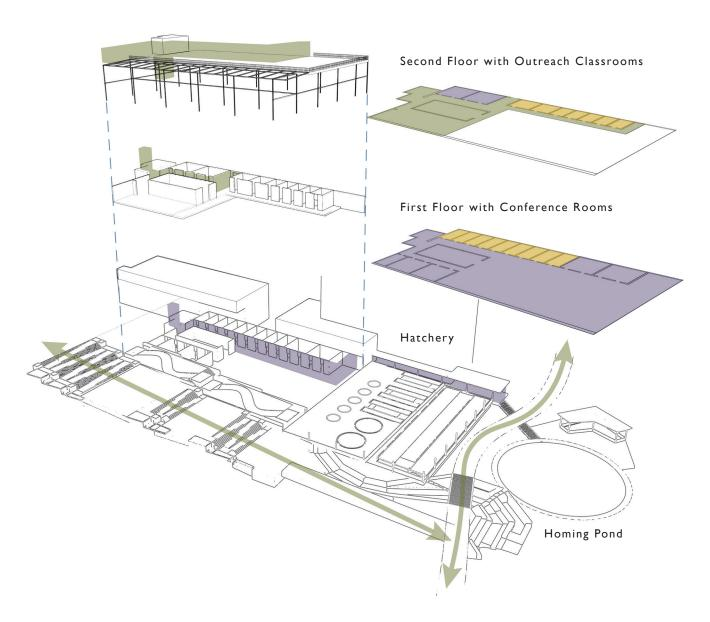
N

50′

21,000 SQ. FT. OF FLEXIBLE RESEARCH SPACE

Green Roof + Viewing Platform

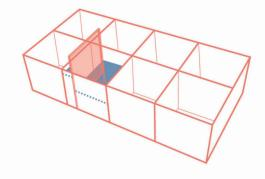




PARTIONABLE RESEARCH



Privately Accessible Research
Publicly Accessible Research



Research Solarium + Artificial Stream

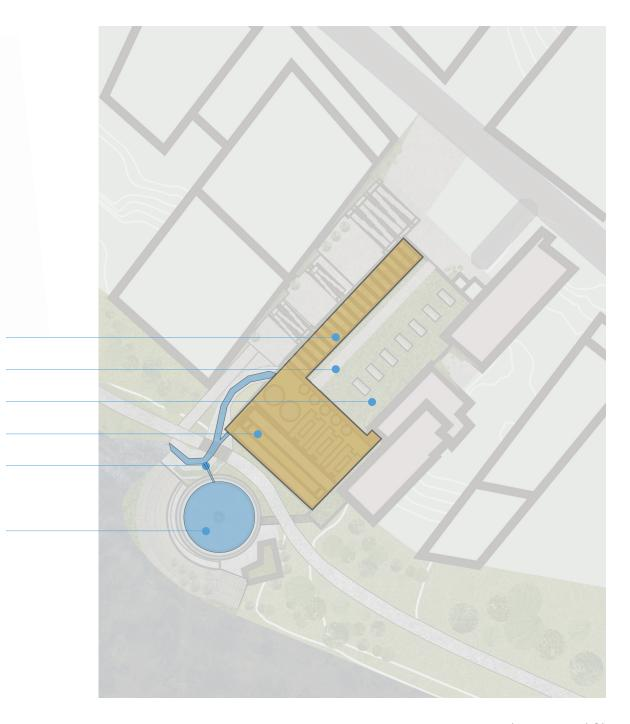
Green Roof + Viewing Platform

Incubation Rooms + Food Storage

Retrofitted Raceway

Fishway + Ladder Access

Homing Pond



HYDROGRAPH



Underground Geothermal Chilling

Water Sent through Artifical Stream

Chilled Water Storage

Underground Clarification Treatment

Water Passes through Hatchery Equipment

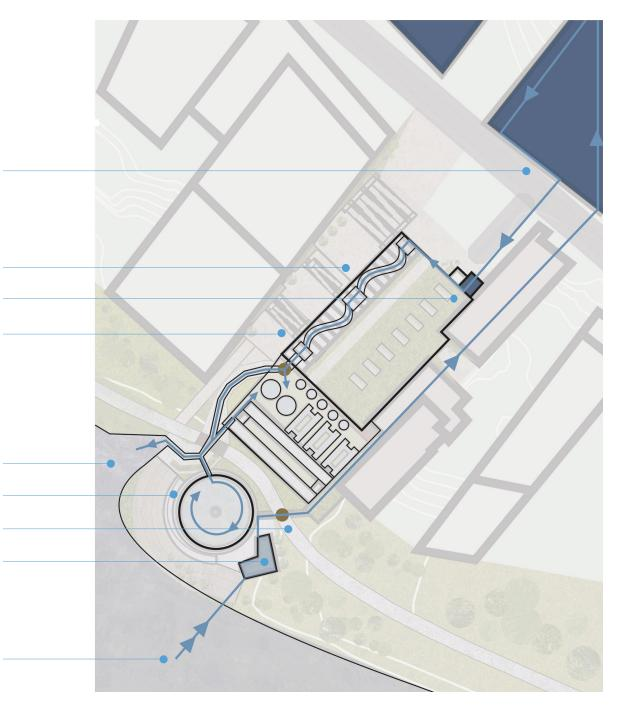
Water Exiting through Fishway and Ladders

Water Circulating through Homing Pond

Underground Clarification Treatment

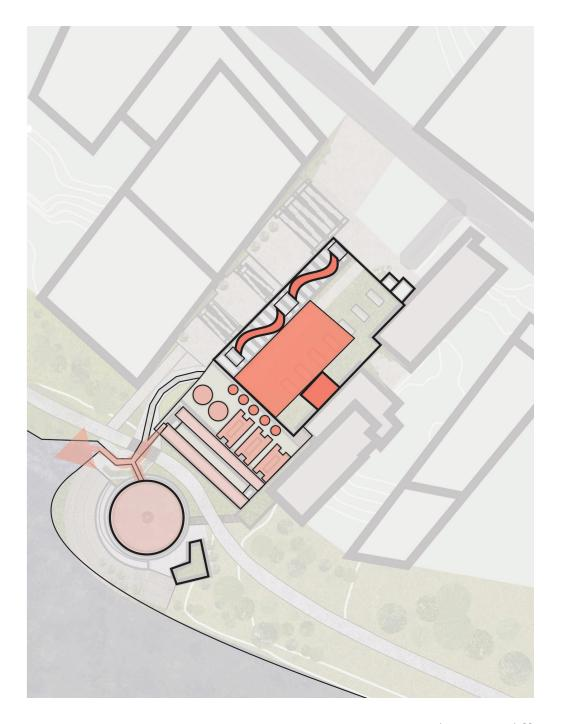
Re-circulating through Pump House

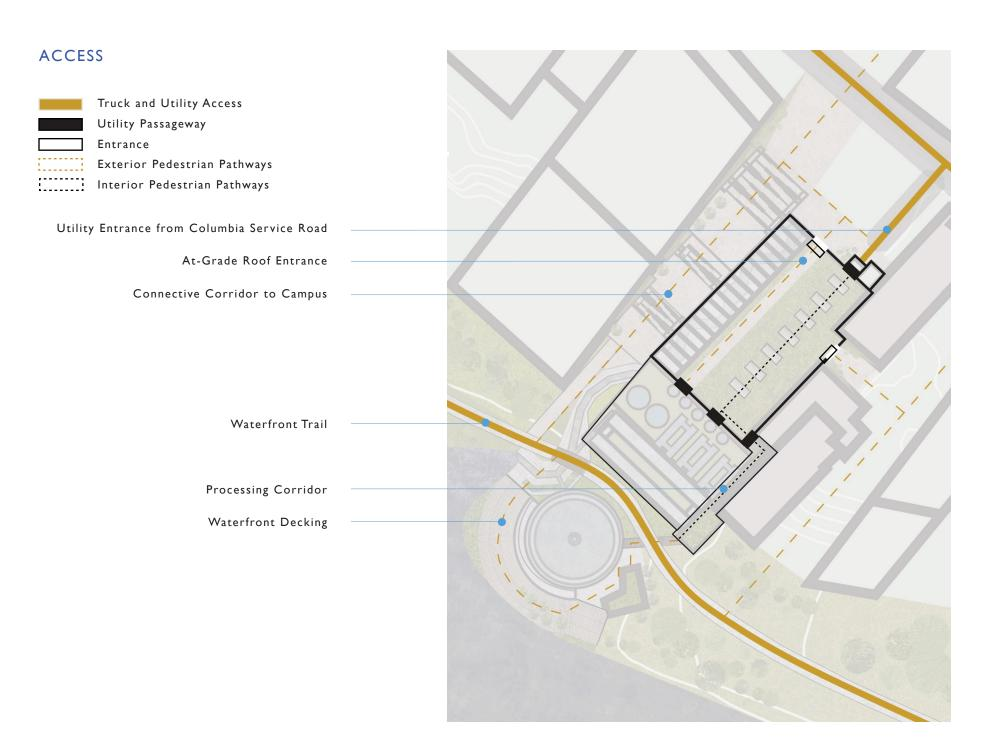
Sourcing Water from Lake Washington




SALMON MOVEMENT







Walking over the fishway.



View looking south from the green roof.



View while walking east on the waterfront trail.

